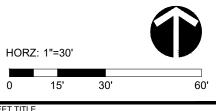


LandDesign. 223 NORTH GRAHAM STREET CHARLOTTE, NC 28202 704.333.0325 WWW.LANDDESIGN.COM REZONING **PETITION #** 2017-105 LENDINGTREE REZONING THE LENDINGTREE CHARLOTTE MECKLENBURG COUNTY, NC 1017090 ISSUANCES NO. DESCRIPTION DATE REZONING SUBMITTAL 6/21/2017 REZONING 8/14/2017 2 **RE-SUBMITTAL** REZONING 9/25/2017 RE-SUBMITTAL DESIGNED BY: DW

DRAWN BY: DW CHECKED BY: ND



TECHNICAL DATA SHEET

RZ1-00

DEVELOPMENT STANDARDS	E. PETITIONER SHALL INSTALL A MINIMUM 5 FOOT WIDE PEDESTRIAN CONNECTION THROUGH THE SOUTHERN
 GENERAL PROVISIONS A. THESE DEVELOPMENT STANDARDS FORM A PART OF THE REZONING PLAN (COMPRISED OF SHEETS RZ1-00 THROUGH RZ5-00) ASSOCIATED WITH THE REZONING PETITION FILED BY REXFORD OFFICE HOLDINGS, LLC (THE "PETITIONER") FOR AN APPROXIMATELY 3.416 ACRE SITE LOCATED ON THE SOUTH SIDE OF REXFORD ROAD, BETWEEN COCA-COLA PLAZA AND ROXBOROUGH ROAD, WHICH SITE IS MORE 	PORTION OF THE SITE AS GENERALLY DEPICTED ON THE REZONING PLAN THAT WILL PROVIDE A PEDESTRIAN CONNECTION FROM TAX PARCEL NO. 177-083-02 THROUGH THE SITE TO TAX PARCEL NO. 177-083-04. THIS PEDESTRIAN CONNECTION WILL STOP AT THE EASTERN AND WESTERN BOUNDARY LINES OF THE SITE, AND THE PEDESTRIAN CONNECTION IS GENERALLY DEPICTED AND DESCRIBED ON THE REZONING PLAN. THE ACTUAL ROUTE OF THIS PEDESTRIAN CONNECTION SHALL BE DETERMINED DURING THE PERMITTING PROCESS.
PARTICULARLY DEPICTED ON THE REZONING PLAN (HEREINAFTER REFERRED TO AS THE "SITE"). THE SITE IS COMPRISED OF TAX PARCEL NO. 177-083-03. PURSUANT TO THIS REZONING PETITION, PETITIONER IS REQUESTING THE REZONING OF THE SITE TO THE MUDD-O ZONING DISTRICT.	F. ALL TRANSPORTATION IMPROVEMENTS WILL BE APPROVED AND CONSTRUCTED BEFORE THE ISSUANCE OF THE FIRST CERTIFICATE OF OCCUPANCY FOR THE SITE OR PHASED PER THE SITE'S DEVELOPMENT PLAN.
B. THE DEVELOPMENT OF THE SITE WILL BE GOVERNED BY THE REZONING PLAN, THESE DEVELOPMENT	5. ARCHITECTURAL AND DESIGN STANDARDS
STANDARDS AND THE APPLICABLE PROVISIONS OF THE CITY OF CHARLOTTE ZONING ORDINANCE (THE "ORDINANCE"). SUBJECT TO THE OPTIONAL PROVISIONS SET OUT BELOW, THE REGULATIONS ESTABLISHED UNDER THE ORDINANCE FOR THE MIXED USE DEVELOPMENT DISTRICT ("MUDD") ZONING DISTRICT SHALL	A. THE MAXIMUM HEIGHT IN STORIES OF THE BUILDING SHALL BE 4 STORIES.
GOVERN THE DEVELOPMENT AND USE OF THE SITE.	B. THE MAXIMUM HEIGHT IN FEET OF THE BUILDING SHALL BE 70 FEET.
C. THE DEVELOPMENT AND USES DEPICTED ON THE REZONING PLAN AND THE DRAWINGS ARE SCHEMATIC IN NATURE AND ARE INTENDED TO DEPICT THE GENERAL ARRANGEMENT OF USES AND IMPROVEMENTS (WHICH INCLUDE THE BUILDING AND THE STRUCTURED PARKING FACILITY) ON THE SITE. ACCORDINGLY,	C. THE MAXIMUM HEIGHT IN FEET OF THE STRUCTURED PARKING FACILITY SHALL BE 46 FEET.
THE LAYOUT, LOCATIONS AND SIZES OF THE USES, IMPROVEMENTS AND SITE ELEMENTS DEPICTED ON THE REZONING PLAN AS WELL AS THE INTERNAL DRIVES AND PARKING AREAS ARE SCHEMATIC IN NATURE AND, SUBJECT TO THE TERMS OF THESE DEVELOPMENT STANDARDS AND THE ORDINANCE, ARE SUBJECT TO MINOR ALTERATIONS OR MODIFICATIONS DURING THE DESIGN DEVELOPMENT AND CONSTRUCTION DOCUMENT PHASES.	D. SET OUT ON SHEETS RZ4-00 AND RZ4-01 OF THE REZONING PLAN ARE CONCEPTUAL, ARCHITECTURAL PERSPECTIVES OF EACH ELEVATION OF THE BUILDING AFTER THE EXPANSION AND RENOVATION OF THE BUILDING. THESE CONCEPTUAL, ARCHITECTURAL PERSPECTIVES ARE INTENDED TO REFLECT THE ARCHITECTURAL STYLE AND CHARACTER OF THE BUILDING AFTER THE EXPANSION AND RENOVATION OF THE SAME, HOWEVER, THE ACTUAL ELEVATIONS OF THE BUILDING AFTER THE EXPANSION AND RENOVATION AND RENOVATION OF THE SAME MAY VARY FROM THE CONCEPTUAL, ARCHITECTURAL PERSPECTIVES
D. THE PURPOSES OF THIS REZONING REQUEST ARE TO ACCOMMODATE THE EXPANSION AND RENOVATION OF THE EXISTING BUILDING LOCATED ON THE SITE (THE "BUILDING") AND THE CONSTRUCTION OF A STRUCTURED PARKING FACILITY ON THE SITE (THE "STRUCTURED PARKING FACILITY").	 PROVIDED THAT THE DESIGN INTENT IS SATISFIED. E. NOTWITHSTANDING THE TERMS OF PARAGRAPH D ABOVE, THE TREE MOTIF AND GREEN WALL DEPICTED ON THE REAR ELEVATION OF THE BUILDING ARE OPTIONAL ELEMENTS, AND THEY MAY OR MAY NOT BE
E. EXCEPT FOR THE RENOVATIONS AND MODIFICATIONS TO THE BUILDING THAT ARE DEPICTED ON THE REZONING PLAN AND ON THE CONCEPTUAL ARCHITECTURAL PERSPECTIVES SET OUT ON SHEETS RZ4-00 AND RZ4-01, THE EXISTING BUILDING WILL BE PRESERVED.	INCORPORATED INTO THESE IMPROVEMENTS AT THE OPTION OF PETITIONER. F. THE PRIMARY EXTERIOR BUILDING MATERIALS FOR THE BUILDING AFTER THE EXPANSION AND
F. FUTURE AMENDMENTS TO THE REZONING PLAN AND/OR THESE DEVELOPMENT STANDARDS MAY BE APPLIED FOR BY THE THEN OWNER OR OWNERS OF THE SITE IN ACCORDANCE WITH THE PROVISIONS OF CHAPTER 6 OF THE ORDINANCE. ALTERATIONS TO THE REZONING PLAN ARE SUBJECT TO SECTION 6.207	RENOVATION OF THE SAME ARE DESIGNATED ON THE CONCEPTUAL, ARCHITECTURAL PERSPECTIVES SET OUT ON SHEETS RZ4-00 AND RZ4-01 OF THE REZONING PLAN.
OF THE ORDINANCE. ALTERATIONS TO THE REZONING PLAN ARE SUBJECT TO SECTION 6.207 OF THE ORDINANCE. 2. OPTIONAL PROVISIONS	G. THE EXPANSION AND RENOVATION OF THE BUILDING AND THE CONSTRUCTION OF THE STRUCTURED PARKING FACILITY MAY NOT OCCUR SIMULTANEOUSLY. THEREFORE, A CERTIFICATE OF OCCUPANCY FOR THE EXPANDED AND RENOVATED BUILDING SHALL NOT BE WITHHELD OR DELAYED IN THE EVENT THAT THE STRUCTURED PARK FACILITY IS NOT COMPLETED AT THE TIME THAT THE EXPANDED AND RENOVATED
THE OPTIONAL PROVISIONS SET OUT BELOW SHALL APPLY TO THE SITE.	BUILDING IS COMPLETED, PROVIDED THAT THE SITE COMPLIES WITH THE OFF-STREET PARKING REQUIREMENTS OF THE ORDINANCE AT SUCH TIME.
A. WALL SIGNS INSTALLED ON THE BUILDING AND WALL SIGNS INSTALLED ON THE STRUCTURED PARKING	6. STREETSCAPE AND LANDSCAPING
 B. A GROUND MOUNTED MONUMENT SIGN WITH A MAXIMUM HEIGHT OF 6 FEET AND A MAXIMUM SIGN AREA OF 36 SQUARE FEET MAY BE INSTALLED ON THE SITE. 	A. PETITIONER SHALL INSTALL A MINIMUM 8 FOOT WIDE PLANTING STRIP AND A MINIMUM 8 FOOT WIDE SIDEWALK ALONG THE SITE'S FRONTAGE ON REXFORD ROAD AS GENERALLY DEPICTED ON THE REZONING PLAN. THE SIDEWALK MAY MEANDER TO SAVE EXISTING TREES PROVIDED THAT A MINIMUM 8 FOOT WIDE PLANTING STRIP IS MAINTAINED. ANY PORTION OF THE SIDEWALK THAT IS LOCATED OUT OF THE RIGHT OF WAY FOR REXFORD ROAD MAY BE LOCATED IN A SIDEWALK UTILITY EASEMENT.
C. A GROUND MOUNTED MONUMENT SIGN MAY BE LOCATED WITHIN THE SETBACK FROM REXFORD ROAD.	B. THE BUILDING SHALL BE SETBACK A MINIMUM OF 40 FEET FROM THE BACK OF THE EXISTING CURB ON
D. IN ADDITION TO ALL OTHER SIGNS ALLOWED IN THE MUDD ZONING DISTRICT (AS MODIFIED BY THESE OPTIONAL PROVISIONS), ONE ROOF SIGN MAY BE INSTALLED ON THE REXFORD ROAD ELEVATION OF THE BUILDING ON THE TOP PORTION OF THE CURTAIN WALL IN THE LOCATION DESIGNATED AS "PROPOSED SIGNAGE" ON THE CONCEPTUAL ARCHITECTURAL PERSPECTIVES. THE MAXIMUM SIGN AREA OF THIS ROOF SIGN SHALL BE 200 SQUARE FEET THIS ROOF SIGN, IF INSTALLED, SHALL BE IN LIEU OF A WALL SIGN ON THE REXFORD ROAD ELEVATION OF THE BUILDING.	REXFORD ROAD. AN OUTDOOR SEATING AND AMENITY AREA SHALL BE LOCATED WITHIN THE FIRST 20 FEET OF THE SETBACK CLOSEST TO THE FACE OF THE BUILDING AS GENERALLY DEPICTED ON THE REZONING PLAN. THE OUTDOOR SEATING AND AMENITY AREA WILL CONTAIN HARDSCAPE AND LANDSCAPING, AND IT WILL CONTAIN SEATING ELEMENTS AND TABLES PROVIDED THAT SUCH ITEMS MAY NOT BE LOCATED WITHIN THE PUBLIC RIGHT OF WAY AND A MINIMUM 8 FOOT WIDE CLEAR SIDEWALK ZONE IS MAINTAINED.
E. THE OPTIONAL PROVISIONS REGARDING SIGNAGE ARE AN ADDITION/MODIFICATION TO THE STANDARDS FOR SIGNS IN THE MUDD ZONING DISTRICT AND ARE TO BE USED WITH THE REMAINDER OF THE MUDD STANDARDS FOR SIGNS THAT ARE NOT MODIFIED BY THESE OPTIONAL PROVISIONS.	C. THE SURFACE PARKING LOTS TO REMAIN ON THE SITE SHALL BE SCREENED IN ACCORDANCE WITH THE REQUIREMENTS OF THE ORDINANCE.
 F. THE BUILDING ENTRANCE REQUIREMENTS OF SECTION 9.8506(2)(H) OF THE ORDINANCE SHALL NOT APPLY TO THE BUILDING. 	D. LANDSCAPING SHALL BE INSTALLED ALONG THE SITE'S FRONTAGE ON REXFORD AS GENERALLY DEPICTED ON THE REZONING PLAN. THE LANDSCAPING MATERIALS TO BE INSTALLED SHALL COMPLEMENT AND BE CONSISTENT WITH THE LANDSCAPING MATERIALS THAT WILL BE INSTALLED ALONG TAX PARCEL NO. 177-083-02'S FRONTAGE ON REXFORD ROAD PURSUANT TO REZONING PETITION NO. 2016-066.
G. SINCE THE STRUCTURED PARKING FACILITY IS LOCATED TO THE REAR OF THE SITE BEHIND THE BUILDING, THE REQUIREMENTS OF SECTION 9.8506(2)(A) OF THE ORDINANCE SHALL NOT APPLY TO THE STRUCTURED	7. ENVIRONMENTAL FEATURES
PARKING FACILITY. NOTWITHSTANDING THE FOREGOING, A MINIMUM 42 INCH TALL CRASH WALL WILL BE PROVIDED TO SCREEN CARS PARKED IN THE STRUCTURED PARKING FACILITY.	A. DEVELOPMENT OF THE SITE SHALL COMPLY WITH THE CHARLOTTE CITY COUNCIL APPROVED AND ADOPTED POST CONSTRUCTION CONTROLS ORDINANCE.
H. AN OUTDOOR SEATING AND AMENITY AREA SHALL BE PERMITTED WITHIN THE FIRST 20 FEET OF THE 40	B. DEVELOPMENT OF THE SITE SHALL COMPLY WITH THE CITY OF CHARLOTTE TREE ORDINANCE.
3. PERMITTED USES/DEVELOPMENT LIMITATIONS	8. SIGNS
A. THE SITE MAY ONLY BE DEVOTED TO THE USES SET OUT BELOW.	A. SUBJECT TO THE OPTIONAL PROVISIONS SET OUT IN THESE DEVELOPMENT STANDARDS, ALL SIGNS INSTALLED ON THE SITE SHALL COMPLY WITH THE REQUIREMENTS OF THE ORDINANCE.
(1) PROFESSIONAL BUSINESS AND GENERAL OFFICE USES AS ALLOWED IN THE MUDD ZONING DISTRICT TOGETHER WITH ANY INCIDENTAL OR ACCESSORY USES ASSOCIATED THEREWITH THAT ARE PERMITTED	9. LIGHTING
UNDER THE ORDINANCE IN THE MUDD ZONING DISTRICT.	A. ANY NEWLY INSTALLED FREESTANDING LIGHTING FIXTURES ON THE SITE (EXCLUDING LOWER, DECORATIVE LIGHTING THAT MAY BE INSTALLED ALONG THE INTERNAL PRIVATE DRIVES AND SIDEWALKS,
 (2) A STRUCTURED PARKING FACILITY AS AN ACCESSORY USE. B. THE MAXIMUM GROSS FLOOR AREA OF THE BUILDING SHALL BE 77,000 SQUARE FEET. 	LANDSCAPING LIGHTING AND UPLIGHTING FOR THE BUILDING OR THE STRUCTURED PARKING FACILITY) SHALL BE FULLY CAPPED AND SHIELDED AND THE ILLUMINATION DOWNWARDLY DIRECTED SO THAT
C. THE GROSS FLOOR AREA OF THE BUILDING SHALL BE 77,000 SQUARE FEET.	DIRECT ILLUMINATION DOES NOT EXTEND PAST ANY PROPERTY LINE OF THE SITE. B. THE MAXIMUM HEIGHT OF ANY NEWLY INSTALLED FREESTANDING LIGHTING FIXTURE ON THE SITE,
MAXIMUM GROSS FLOOR AREA OF THE BUILDING.	INCLUDING ITS BASE, SHALL BE 34 FEET.
 4. TRANSPORTATION A. VEHICULAR ACCESS SHALL BE AS GENERALLY DEPICTED ON THE REZONING PLAN. THE PLACEMENT AND 	C. THE MAXIMUM HEIGHT OF ANY FREESTANDING LIGHTING FIXTURE INSTALLED ON THE TOP LEVEL OF THE STRUCTURED PARK FACILITY, INCLUDING ITS BASE, SHALL BE 24 FEET AS MEASURED FROM THE DRIVE SURFACE.
CONFIGURATION OF THE ACCESS POINTS ARE SUBJECT TO ANY MINOR MODIFICATIONS REQUIRED BY THE CHARLOTTE DEPARTMENT OF TRANSPORTATION ("CDOT").	D. ANY LIGHTING FIXTURES ATTACHED TO THE BUILDING OR TO THE STRUCTURED PARKING FACILITY SHALL BE DECORATIVE, CAPPED AND DOWNWARDLY DIRECTED.
B. THE ALIGNMENT OF THE INTERNAL VEHICULAR CIRCULATION AREAS AND DRIVEWAYS MAY BE MODIFIED BY PETITIONER TO ACCOMMODATE CHANGES IN TRAFFIC PATTERNS, PARKING LAYOUTS AND ANY	10. BINDING EFFECT OF THE REZONING DOCUMENTS AND DEFINITIONS
ADJUSTMENTS REQUIRED FOR APPROVAL BY CDOT IN ACCORDANCE WITH APPLICABLE PUBLISHED STANDARDS.	A. IF THIS REZONING PETITION IS APPROVED, ALL CONDITIONS APPLICABLE TO THE USE AND DEVELOPMENT OF THE SITE IMPOSED UNDER THESE DEVELOPMENT STANDARDS AND THE REZONING PLAN WILL, UNLESS
C. SUBJECT TO THE APPROVAL OF CDOT AND ANY OTHER GOVERNMENTAL AGENCIES, PETITIONER SHALL INSTALL A MINIMUM 6 FOOT WIDE PEDESTRIAN CROSSING (THE "PEDESTRIAN CROSSING") WITHIN REXFORD ROAD THAT WILL PROVIDE A PEDESTRIAN CONNECTION FROM THE SITE TO THE NORTH SIDE OF REXFORD	AMENDED IN THE MANNER PROVIDED UNDER THE ORDINANCE, BE BINDING UPON AND INURE TO THE BENEFIT OF PETITIONER AND THE CURRENT AND SUBSEQUENT OWNERS OF THE SITE AND THEIR RESPECTIVE SUCCESSORS IN INTEREST AND ASSIGNS.
ROAD AS GENERALLY DEPICTED ON THE REZONING PLAN. THE ACTUAL LOCATION OF THE PEDESTRIAN CROSSING SHALL BE DETERMINED DURING THE PERMITTING PROCESS. IN THE EVENT THAT PETITIONER CANNOT OBTAIN ALL APPROVALS AND PERMITS REQUIRED TO INSTALL THE PEDESTRIAN CROSSING, THEN PETITIONER SHALL HAVE NO OBLIGATION TO INSTALL THE PEDESTRIAN CROSSING. PERMITS FOR THE PLANNED IMPROVEMENTS TO THE SITE AND CERTIFICATES OF OCCUPANCY FOR THE BUILDING AND/OR THE STRUCTURED PARKING FACILITY SHALL NOT BE WITHHELD OR DELAYED IN THE EVENT THAT	B. THROUGHOUT THESE DEVELOPMENT STANDARDS, THE TERM "PETITIONER" SHALL BE DEEMED TO INCLUDE THE HEIRS, DEVISEES, PERSONAL REPRESENTATIVES, SUCCESSORS IN INTEREST AND ASSIGNS OF PETITIONER OR THE OWNER OR OWNERS OF THE SITE FROM TIME TO TIME WHO MAY BE INVOLVED IN ANY FUTURE DEVELOPMENT THEREOF.
PETITIONER CANNOT OBTAIN ALL APPROVALS AND PERMITS REQUIRED TO INSTALL THE PEDESTRIAN CROSSING, OR IN THE EVENT THAT PETITIONER IS WAITING TO RECEIVE THE REQUIRED APPROVALS OR THE DENIAL OF SUCH APPROVALS FOR THE PEDESTRIAN CROSSING AFTER HAVING APPLIED FOR SUCH APPROVALS.	C. ANY REFERENCE TO THE ORDINANCE HEREIN SHALL BE DEEMED TO REFER TO THE REQUIREMENTS OF THE ORDINANCE IN EFFECT AS OF THE DATE THIS REZONING PETITION IS APPROVED.
D. PETITIONER SHALL INSTALL A MINIMUM 5 FOOT WIDE PEDESTRIAN CONNECTION THROUGH THE SITE FROM THE 8 FOOT WIDE SIDEWALK TO BE INSTALLED ALONG THE SITE'S FRONTAGE ON REXFORD ROAD TO THOSE PARCELS OF LAND DESIGNATED AS TAX PARCEL NOS. 177-083-02 AND 177-083-01 AS GENERALLY DEPICTED AND DESCRIBED ON THE REZONING PLAN. THIS PEDESTRIAN CONNECTION SHALL STOP AT THE BOUNDARY LINE OF THE SITE. THE ACTUAL ROUTE OF THIS PEDESTRIAN CONNECTION SHALL BE DETERMINED DURING THE PERMITTING PROCESS.	

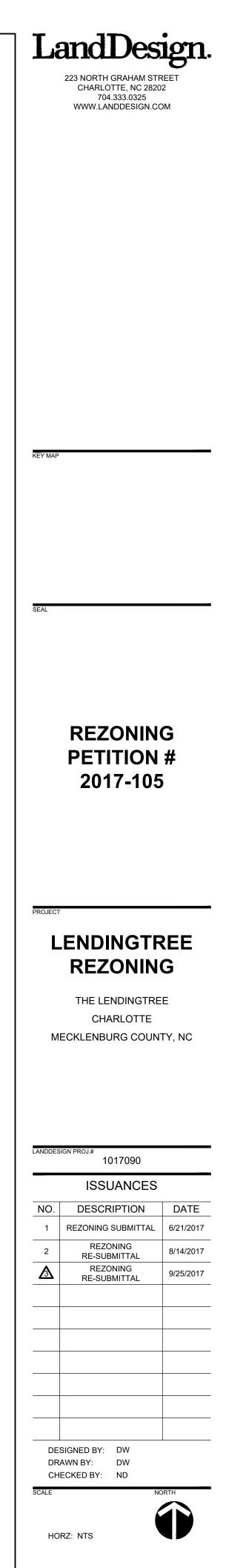
6/1/2017 3:19 PM DWALLS N:_2017\1017090\CAD\EXHIBITS\ZONING PLANS\RZ2-00.DWG

DESIGN STANDARDS

NDSCAPING

JRES

E REZONING DOCUMENTS AND DEFINITIONS



VICINITY MAP - NOT TO SCALE



RZ2-00

ORIGINAL SHEET SIZE: 24" X 36"

DEVELOPMENT STANDARDS




LandDesign. 223 NORTH GRAHAM STREET CHARLOTTE, NC 28202 704.333.0325 WWW.LANDDESIGN.COM REZONING **PETITION #** 2017-105 LENDINGTREE REZONING THE LENDINGTREE CHARLOTTE MECKLENBURG COUNTY, NC 1017090 ISSUANCES NO. DESCRIPTION DATE REZONING SUBMITTAL 6/21/2017 1 REZONING 8/14/2017 2 **RE-SUBMITTAL** REZONING ◬ 9/25/2017 RE-SUBMITTAL

SCHEMATIC SITE PLAN RZ3-00

DESIGNED BY: DW DRAWN BY: DW CHECKED BY: ND


HORZ: 1"=30'

15' 30'



6/1/2017 3:19 PM DWALLS N:_2017\1017090\CAD\EXHIBITS\ZONING PLANS\RZ4-00.DWG










IT IS THE CURRENT INTENT THAT THE COMPLETED DESIGN INCLUDE THE EXTERIOR FINISHES, AND CONFIGURATION THEREOF, AS INDICATED ON THESE DRAWINGS SUBMITTED FOR REZONING. THE OWNER RESERVES THE RIGHT TO MAKE MODIFICATIONS TO THE DESIGN IN ORDER TO REALIZE OVERALL BUILDING AESTHETIC IMPROVEMENTS.

lendingtree

LENDING TREE DR. EAST / WEST PERSPECTIVES SCALE: DATE: 08/03/17



LandDesign.

223 NORTH GRAHAM STREET CHARLOTTE, NC 28202 704.333.0325 WWW.LANDDESIGN.COM

LENDINGTREE REZONING

THE LENDINGTREE CHARLOTTE MECKLENBURG COUNTY, NC

LANDDES	LANDDESIGN PROJ.# 1017090				
	ISSUANCES				
NO.	DESCRIPTION	DATE			
1	REZONING SUBMITTAL	6/21/2017			
2	REZONING RE-SUBMITTAL	8/14/2017			
3	REZONING RE-SUBMITTAL	9/25/2017			
	DESIGNED BY: DW				
	DRAWN BY: DW CHECKED BY: ND				
SCALE	NC	ORTH			
	6				
HC	HORZ: NTS				
ELEVATIONS AND					
	PERSPECTIVES				

SHEET NUMBER RZ4-01

ORIGINAL SHEET SIZE: 24" X 36"



LandDesign.

223 NORTH GRAHAM STREET CHARLOTTE, NC 28202 704.333.0325 WWW.LANDDESIGN.COM

REZONING PETITION # 2017-105

LENDINGTREE REZONING

THE LENDINGTREE CHARLOTTE MECKLENBURG COUNTY, NC

LANDDES	LANDDESIGN PROJ.# 1017090					
	ISSUANCES					
NO.	DESCRIF	TION	DATE			
1	REZONING SL	JBMITTAL	6/21/2017			
2	REZONING RE-SUBMITTAL		8/14/2017			
3	REZONING RE-SUBMITTAL		9/25/2017			
)W				
	DRAWN BY: DW CHECKED BY: ND					
SCALE		NC	RTH			
			10			
HC	HORZ: 1"=30'					
0	15' 3	30'	60'			
SHEET T	SHEET TITLE					
EXISTING CONDITIONS PLAN						

