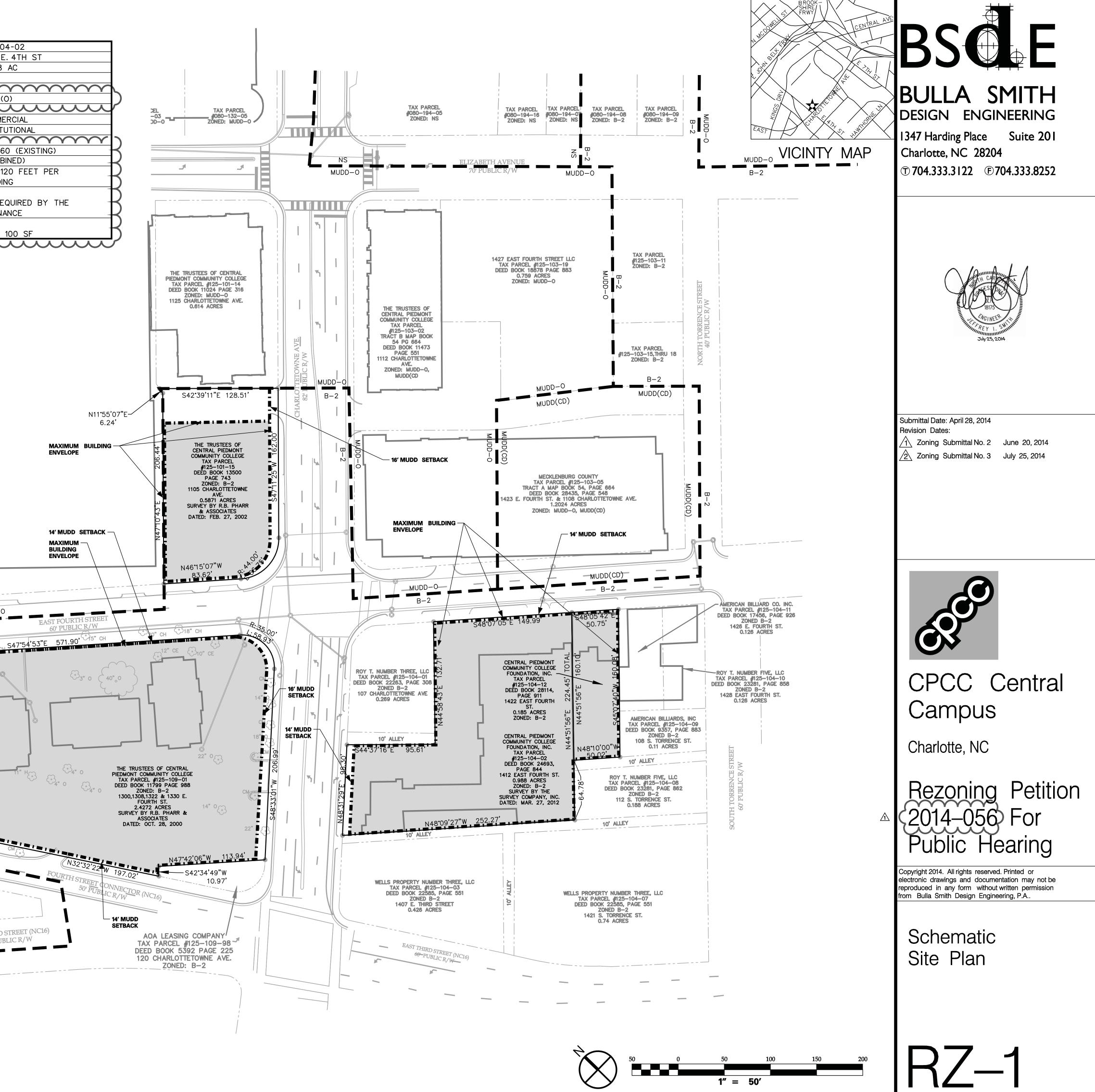
AX PARCEL	125-109-01	125-101-15	125-104-12	125-104-0
ARCEL ADDRESS	1300 E. 4TH ST 2.4272 AC	1105 CHARLOTTETOWNE AVE 0.5871 AC	. 1422 E. 4TH ST 0.1850 AC	1412 E. 4T 0.988 AC
XISTING ZONING	B-2	B-2	B-2	B-2
ROPOSED ZONING	MUDD(O)	MŲDD(O)	MUDD(O)	MUDD(O)
XISTING USE				
ROPOSED USE				
UILDINĠ ÁREÁ MAX. BLDG. AREA	46'114 SF (EXISTING) ' 400,000 SF	0 SF (EXISTING)' 144,000 SF		SF (COMBINED
AXIMUM BLDG. HEGHT	MAX. 120 FEET PER BUILDING	MAX. 120 FEET PER BUILDING	MAX. 120 FEET PER BUILDING	MAX. 120 F BUILDING
ROPOSED PARKING	AS REQUIRED BY THE ORDINANCE	AS REQUIRED BY THE ORDINANCE	AS REQUIRED BY THE ORDINANCE	AS REQUIF ORDINANCE
PEN SPACE AMOUNT	1 SF/ 100 SF	1 SF/ 150 SF	1 SF/ 200 SF	1 SF/ 100
		С 10° СН 15° О С 70° С 4 С 70° С 70° С 4 С 70° С		
		B	DAVIDLAND LLC TAX PARCEL #125-105-27 DEED BOOK 8627 PAGE 724	
			ZONED: MUDD(CD)	
			ZONED: MUDD(CD)	EAST THIRD STRE 60' PUBLIC I



	1. SITE DEVELOPMENT DATA	
	SITE AREA:	+/-4.187 Acres
	PARCEL ID NUMBERS:	125-101-15; 125-104-02; 125-104-12; 125-109-01
	EXISTING ZONING:	B-2
	EXISTING USE:	OFFICES, CLASSROOMS AND VACANT
î	PROPOSED ZONING:	MUDD (O)
	PROPOSED USE:	COMMUNITY COLLEGE CAMPUS TO INCLUDE OFFICES,
	MAXIMUM BUILDING SF:	PARCEL 125-109-01= 400,000 SF PARCEL 125-101-15= 144,000 SF PARCEL 125-104-12 & 02= 365,000 SF
	BUILDING HEIGHT: PARKING REQUIRED:	AS REQUIRED BY THE ORDINANCE
Ŷ	OPEN SPACE:	PARCEL 125-109-01= 1 SF/100 SF PARCEL 125-101-15= 1 SF/150 SF PARCEL 125-104-12= 1SF/200 SF PARCEL 125-104-02= 1SF/100 SF

### **GENERAL PROVISIONS:**

These Development Conditions form a part of the rezoning petition filed by Central Piedmont Community α. College ("Petitioner" or "Owner") to accommodate the future development of an approximately 4.187 acré site consisting of four 4 parcels located at the intersection of E. 4th Street and Charlottetowne Avenue in Charlotte, North Carolina, and which is more particularly depicted on the enclosed Site Plan (the "Site").

b. Petitioner desires to rezone the Site to a zoning classification compatible with its existing Central Campus to allow for seamless expansion of the Existing Campus and harmonious development of the Site.

c. Proposed plans currently call for the development of a Basic Skills Literacy Center on parcels 125-104-12 and 02 (former JLC and adjacent office building), said building to include Intake/ Orientation facilities, classrooms and labs, offices, in addition to space for Social Services; development of a new classroom building on parcel 125-101-15 (vacant, former Athens restaurant site) to include classrooms and labs with a possible upper level connection to the adjacent IT Building. Proposed development of parcel 125-109-01 ( "Colony Condos" site) to include maximum 400,000 SF building with structured parking. -Petitioner reserves the right to alter the size and use of the proposed buildings so long as the proposed

uses meet the conditions of MUDD subject to the conditions set forth in this Rezoning Petition. d. These Development Conditions, the Site Plan, Petitioner's Application for Rezoning ("Application") and any revisions thereof are collectively referred to as the "Rezoning Petition" or "Conditional Plan".

e. The development of this Site will be governed by the Rezoning Petition, the Site Plan, and the applicable provisions of the City of Charlotte's Zoning Ordinance (the "Ordinance").

Alterations to the Conditional Plan are subject to Section 6.207 Alternations to Approval of the Ordinance.

#### **OPTIONAL PROVISIONS** 3.

a. The MUDD (0) is provided herein to permit existing uses on the Site to remain until new development commences at a particular, individual portion on the Site, at which time said new development shall comply with the foregoing use provision.

b. The MUDD (O) is provided herein to permit existing parking and/or loading conditions on the Site to remain until new development commences at a particular, individual portion on the Site, at which time said new -development shall comply with the provisions of the MUDD district, subject to the conditions set forth in this-Rezoning Petition.

c. The MUDD (0) is provided herein to permit existing bicycle parking conditions on the Site to remain - until new development commences at a particular, individual portion on the Site, at which time said new \_development shall comply with the bicycle parking provision's of the MUDD district, subject to the conditions set forth in this Rezoning Petition.

-d. The MUDD (O) is provided herein to permit existing development conditions on the Site to remain until new development commences at a particular, individual portion on the Site, at which time said new development shall comply with the provisions of the MUDD district, subject to the conditions set forth in this Rezoning Petition.

e. New building construction on the Site shall comply with all applicable requirements and regulations of the MUDD zoning district, subject to the conditions set forth in this Rezoning Petition. The MUDD (O) is provided herein to permit existing development conditions on the Site to remain until new building construction - commences at a particular, individual building on the Site, at which time said new building construction shall comply with the provisions of the MUDD district, subject to the conditions set forth in this Rezoning Petition.

Alterations and renovations to existing structures which do not require the removal of the structure \_ and which do not otherwise comply with all applicable provisions of the MUDD district shall be permitted to undergo said alterations and renovations without compliance to those provisions of the MUDD district which said structure does not currently comply with. In any event, existing buildings which are renovated shall not increase in non-conformance through such renovations (for example: eliminating existing windows at street level).

g. The MUDD (0) is provided here to permit flexibility from the MUDD district streetscape design — requirements (for example: the location of existing sidewalks, street trees, landscaping areas, etc.) as there \_may be instances when the established streetscape design shall remain "as is" or may be modified (for example, allow sidewalks to meander to protect existing trees) without strict adherence to the required streetscape design. Such optional design shall be jointly and respectively determined by the petitioner and the -staff of the Charlotte-Mecklenburg Planning Commission on the basis of assessing the overall practicality of implementing the required streetscape design versus such factors as the locations and maturity of present trees and landscaping, the location and width of present sidewalks, the existence of other trees and landscaping which pose as an interference, the location of present and future buildings, whether or not -pedestrian benefits are significantly enhanced, and other similar considerations which would have a practical \_bearing on the implementation of required streetscape designs or not.

 $\Lambda$ 

#### PERMITTED USES 4.

### **TRANSPORTATION:**

a. Parkina:

- (1) Quantities and design of surface. New parking or loading areas developed on t requirements and regulations of the MUDD zoning district. New bicycle parking space on the Site shall be provided in accordance with the Ordinance.
- -(2) The ground floor of any parking decks along public streets will be wrapped in a provided, however, nothing hérein shall prohibit Petitioner from providing ground floor parking deck.

(2) Adequate sight triangles for any new development of the Site shall be reserve  $\Lambda$ trees, berms, walls, fences, and/or identification signs must not interfere with sight di

### **ARCHITECTURAL STANDARDS:**

### STREETSCAPE AND LANDSCAPING:

#### SIGNAGE 8.

## LIGHTING:

a. Subject to the conditions set forth herein, freestanding lighting will be limited to have full cut-off lighting fixtures.

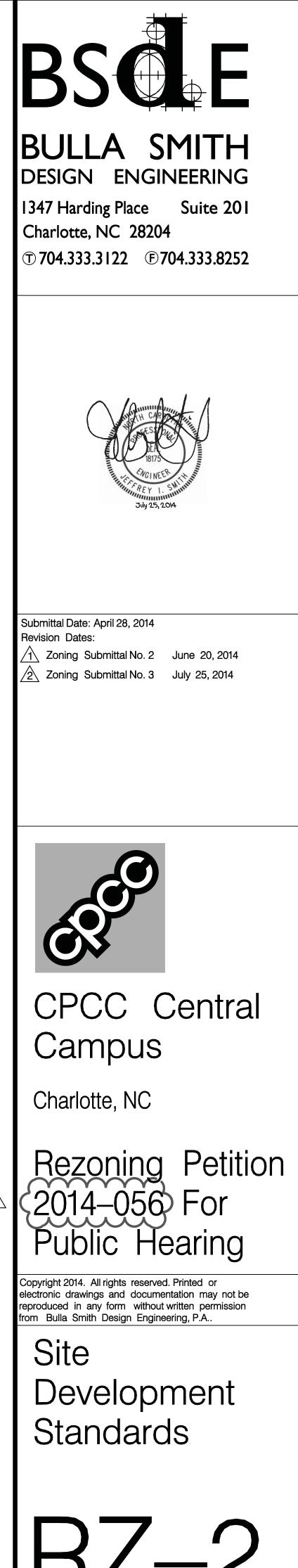
### **AMENDMENTS TO REZONING PLAN:**

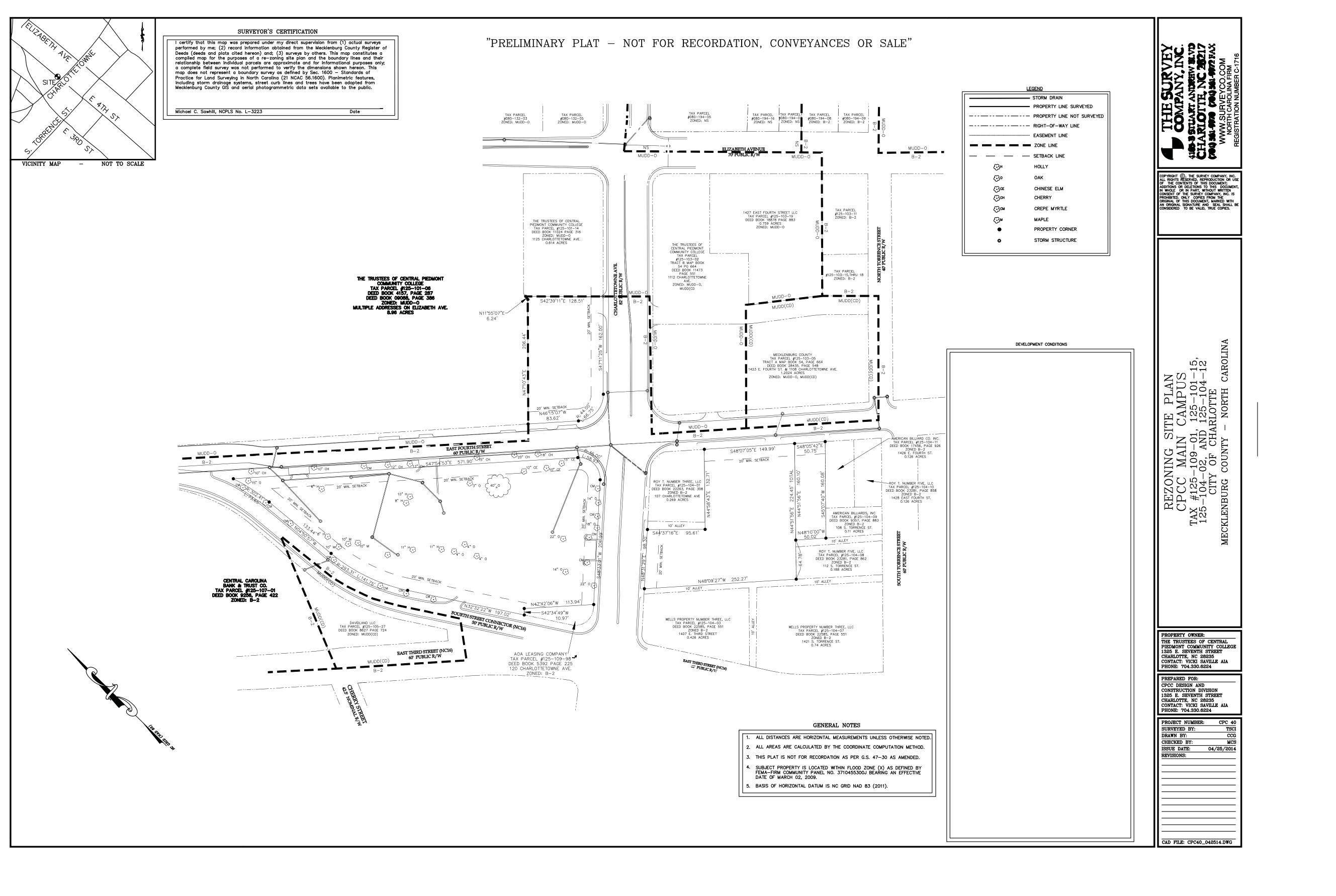
### **VESTING:**


### **BINDING EFFECT OF THE REZONING PETITION:**

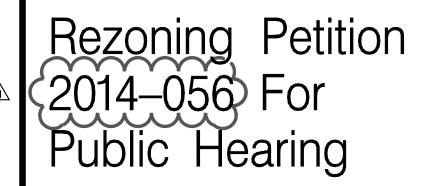
If this Rezoning Petition is approved, all conditions applicable to development of the S conditions and the Conditional Plan, will, unless amended in the manner provided unde to the benefit of Petitioner and subsequent owners of the Site and their respective successors in interest or assigns, throughout these development conditions, the terms to include the heirs, devisees, personal representatives, successors in interest and assigns of the Petitioner or the owner or owners of the Site from time to time who may be involved in any future development thereof.

h. The MUDD (0) is provided herein to permit existing signage on the Site to remain until new development commences at a particular, individual portion on the Site, at which time said new development shall comply with the signage provisions of the MUDD district subject to the conditions set forth in this Rezoning Petition.	3
i. The MUDD (0) is provided herein to permit existing lighting conditions on the Site to remain untilnew development commences at a particular, individual portion on the Site, at which time said new development shall comply with the lighting provisions of the MUDD district, subject to the conditions set forth in this Rezoning Petition.	3
4. PERMITTED USES	
a. Any new development on the Site will be devoted to use as a Community College Campus, including, but not limited to, classrooms, labs, conference rooms or centers and offices, together with incidental and/or accessory uses associated therewith, that are permitted under the Ordinance by right or under prescribed conditions in the MUDD Zoning District.	
5. TRANSPORTATION: a. Parking:	$\overline{\ }$
(1) Quantities and design of surface. New parking or loading areas developed on the Site shall comply with all applicable requirements and regulations of the MUDD zoning district. New bicycle parking spaces, long term and short term, developed on the Site shall be provided in accordance with the Ordinance.	3
(2) The ground floor of any parking decks along public streets will be wrapped in active uses oriented to the street; provided, however, nothing herein shall prohibit Petitioner from providing ground floor parking "behind" said active uses within parking deck.	3
<ul> <li>b. Driveways:</li> <li>(1) Access to the Site will be determined after orientation of the proposed buildings in relation to the adjacent rights of way</li> </ul>	
is established; provided, however, each parcel shall have access along each right of way it abuts. (2) Adequate sight triangles for any new development of the Site shall be reserved at the street entrance(s). All proposed trees, berms, walls, fences, and/or identification signs must not interfere with sight distances at the entrance(s).	$\mathcal{L}$
(3) If required by CDOT during the permitting process, Petitioner will conduct a traffic impact study to determine traffic impacts, and associated mitigations, if any, caused by the development of the site before a building permit is issued for any parcel covered under the current Rezoning Petition.	3
(4) Any existing/proposed driveway connections to 4th Street and Charlottetowne Avenue will require driveway permits to be submitted to CDOT for review and approval. The exact driveway locations and type/width of the driveways will be determined by CDOT during the driveway permit process, provided however, Petitioner shall be permitted to have access along each right of way a particular parcel abuts.	Y T T
(5) All proposed commercial driveway connections to a future public street will require a driveway permit to be submitted to CDOT for review and approval.	3
(6) Any fence or wall constructed along or adjacent to any sidewalk or street right of way requires a certificate issued by CDOT.	3
-(7) A Right of Way Encroachment Agreement is required for installation of any nonstandard item(s) (irrigation systems, decorative concrete pavement, brick pavers, etc.) within a proposed/existing City maintained street right of way by a private individual, group, business, or homeowner's/ business association. An encroachment agreement must be approved by CDOT prior to the construction/installation of the non-standard item(s). Contact CDOT for additional information concerning cost, submittal and liability insurance coverage requirements.	J
6. ARCHITECTURAL STANDARDS:	مى
a. Building materials such as brick and cast stone elements and architectural styles for new building construction and/or any renovations to existing buildings on the Site will harmonize with, and be comparable to, the materials and architectural styles of those buildings located on Petitioner's existing Central Campus (the "Existing Campus"). Exterior building materials for new building construction and/or sheet metal siding.	3
7. STREETSCAPE AND LANDSCAPING:	
a. Subject to the conditions set forth herein, it is intended that each building site shall comply with required streetscapes as each new building is constructed.	3
<ul> <li>8. SIGNAGE</li> <li>a. Any new signage on the Site shall be regulated by all applicable standards and requirements of the Ordinance, subject to</li> </ul>	$\left\{ \right.$
the conditions set forth herein.	کر
<ul> <li>9. LIGHTING:</li> <li>a. Subject to the conditions set forth herein, freestanding lighting will be limited to twenty five feet in height. All lighting to</li> </ul>	$\overline{\ }$
<ul> <li>have full cut-off lighting fixtures.</li> <li>b. Any new lighting on the Site shall be regulated by all applicable standards and requirements of the Ordinance and shall harmonize with and be comparable to the lighting located on the Existing Campus.</li> </ul>	5
<b>AMENDMENTS TO REZONING PLAN:</b> Future amendments to this Conditional Plan, including these development conditions may be applied for by the then Owner or Owners of the Site in accordance with the provisions of Chapter 6 of the Ordinance.	
VESTING:	
Pursuant to the provisions of Section 1.110 of the Ordinance and N.C.G.S. § 160A-385.1, due to the nature of the redevelopment, the level of investment, the timing of the redevelopment and certain infrastructure, economic cycles and market conditions this Rezoning Petition includes vesting of the approved Conditional Plan and conditional zoning district associated with this Rezoning Petition for a five (5) year period	
BINDING EFFECT OF THE REZONING PETITION:	
If this Rezoning Petition is approved, all conditions applicable to development of the Site imposed under these development conditions and the Conditional Plan, will, unless amended in the manner provided under the Ordinance, be binding upon and inure to the benefit of Petitioner and subsequent owners of the Site and their respective heirs, devisees, personal representatives, successors in interest or assigns, throughout these development conditions, the terms Petitioner and Owner(s) shall be deemed	









Copyright 2014. All rights reserved. Printed or electronic drawings and documentation may not be reproduced in any form without written permission from Bulla Smith Design Engineering, P.A..

# Existing Conditions

|RZ-3|

1‴ = 100′

400