

5815 Westpark Drive Charlotte, NC 28217 T: 704.525.6350 F: 704.561.8700

www.littleonline.com

This drawing and the design shown are the property of Little Diversified Architectural Consulting. The reproduction, copying or other use of this drawing without their written consent is prohibited and any infringement will be subject to legal action.

—© Little 2014 —

----____

Rezoning Petition 2014-079

06/19/14 10.17.14 PER REVIEW COMMENTS PER REVIEW 11.21.14 COMMENTS SITE PLAN
AMENDMENT 12.18.17 EDDIE PORTIS, AIA, LEED® AP BD+C

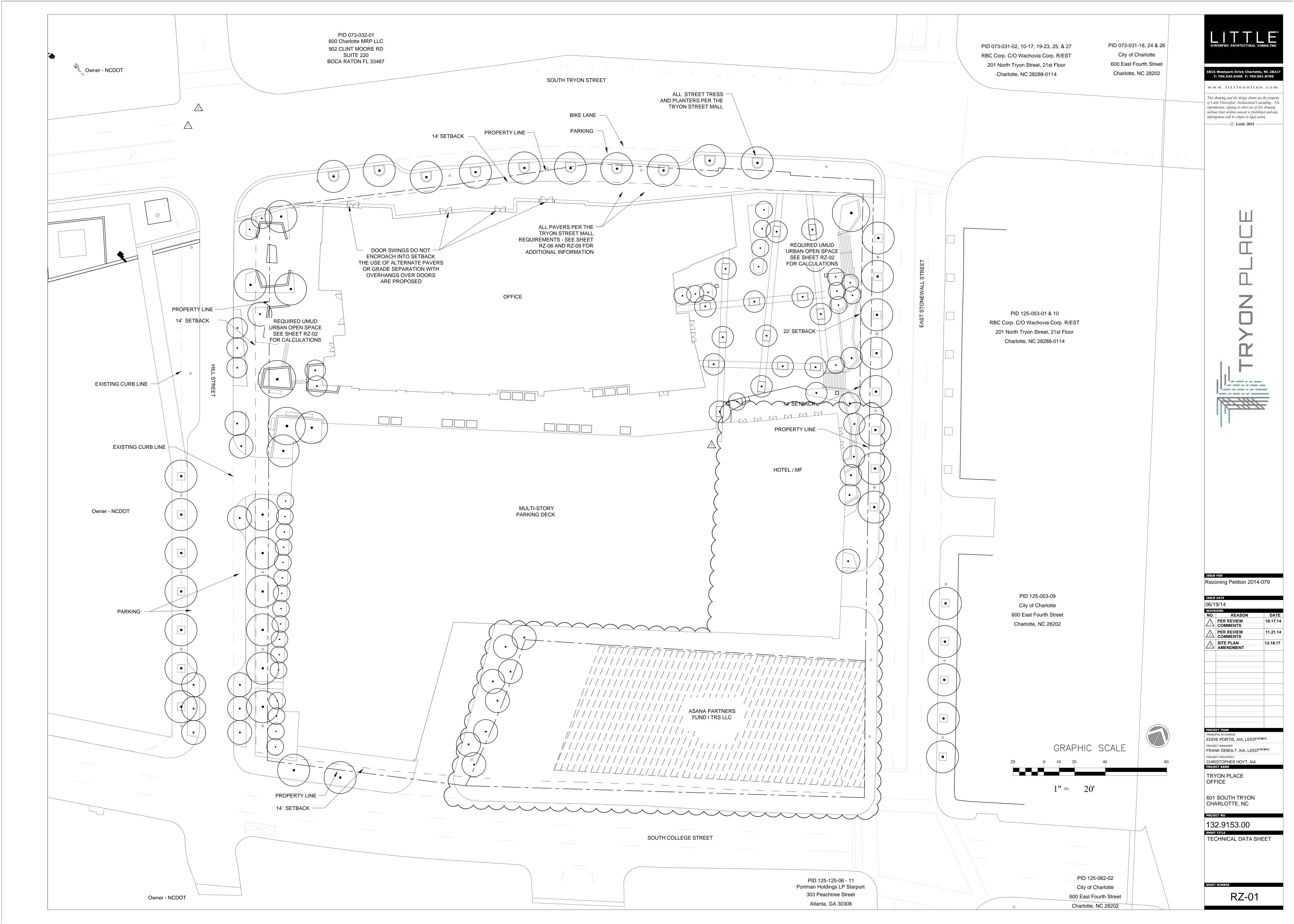
PROJECT MANAGER FRANK DEBOLT, AIA, LEED® AP BD+C CHRISTOPHER HOYT, AIA

TRYON PLACE OFFICE

601 SOUTH TRYON CHARLOTTE, NC

132.9153.00

EXISTING CONDITIONS LDSI SURVEY



$\stackrel{\frown}{\longrightarrow}$ 1. General Provisions

The Development Standards set forth herein are an amendment to the Development Standards submitted and approved in a 2014 Rezoning Plan (Petition No. 2014-079). The purpose of this Site Plan Amendment is to obtain approval of additional "Optional" provisions allowing deviations from certain provisions of the City of Charlotte Zoning Ordinance (the "Ordinance") as allowed by section 9.908 of the Ordinance to provide additional development flexibility which will facilitate the development of a 3.5 +/- acre property bounded by Tryon Street, Stonewall Street, College Street and Hill Street in the City of Charlotte comprised of Mecklenburg County Tax Parcel numbers 125-121-01, 125-121-02, 125-121-03 and 125-121-05 (the "Site"). For the most part, the development standards set forth below are identical to the Development Standards in Rezoning Petition 2014-079. To be clear, provisions of Rezoning Petition 2014-079 are set forth below for ease of recognition. They do not create new entitlements in addition to those in Rezoning Petition 2014-079.

If the Petitioner seeks to take advantage of any of the "Optional" provisions approved as part of the Rezoning Petition, development of the Site will be governed by the accompanying Technical Data Sheet, these Development Standards (including any Optional provisions utilized) and the applicable provisions Ordinance. The development depicted on the Technical Data Sheet is intended to reflect in general terms, the arrangement, location and design of the component parts and street improvements for the Site as if the Optional provisions requested in these Development Standards are implemented.

However, any deviations from the UMUD minimum standards are Optional in nature and relate only to the development and street improvements proposed by the accompanying Technical Data Sheet and these Development Standards. The Site may also be developed in accordance with the standard UMUD requirements and other applicable minimum standards established by other City of Charlotte codes, ordinances and policies. Accordingly, the Petitioner expressly reserves the right to develop the Site and/or portions thereof in a manner wholly different from the development depicted on the Technical Data Sheet in any manner permitted by the Ordinance and other City of Charlotte codes, ordinances and policies as if no Optional provision had been applicable.

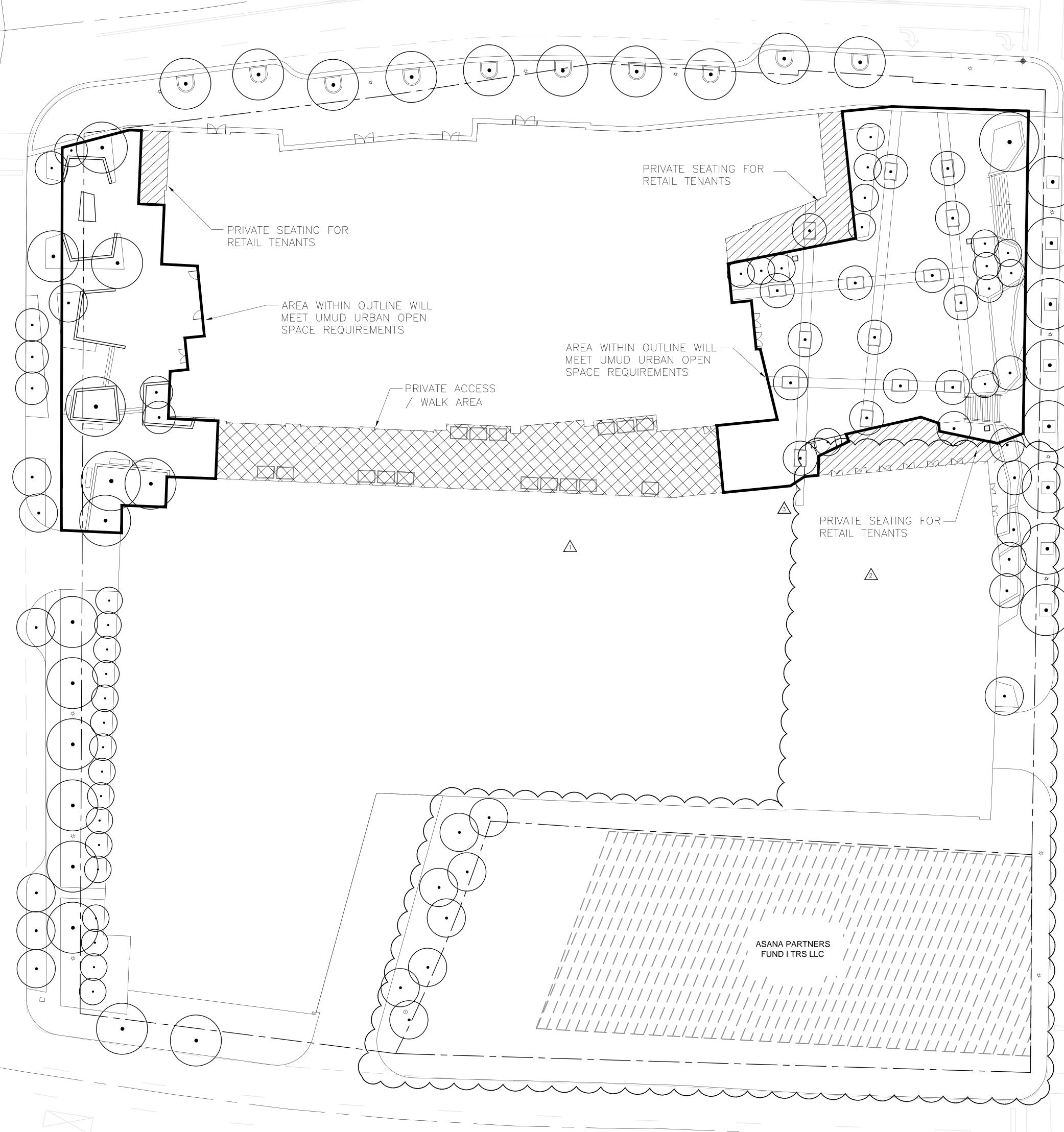
Except as otherwise provided under the UMUD-Optional provisions set forth under Paragraph 2 of these Development Standards and unless the accompanying Technical Data Sheet or these Development Standards establish more stringent standards, the regulations established under the Ordinance for the UMUD Zoning District shall govern all development taking place on the Site.

Alterations or modifications which, in the opinion of the Planning Director, substantially alter the character of the development or significantly alter the accompanying Technical Data Sheet or its respective conditions shall not be deemed to be minor and may only be made in accordance with the provisions of subsections 6.207(1) or (2) of the Ordinance, as applicable.

2. UMUD Optional Provisions

Pursuant to the Optional provisions of Section 9.908 of the Ordinance, the Petitioner seeks approval of the following UMUD Optional provisions to allow deviations from specific provisions of the Ordinance in order to accommodate the development depicted on the Technical Data Sheet:

- (a) Deviations from the signage standards established under Section 9.906(e) of the Ordinance to allow up to two attached electronic signs (video or LED screen) with a maximum size of 300 square feet each. Design and location of these signs shall be reviewed and approved by the Planning Department prior to application for sign permits. This signage shall be limited to building identification, tenant identification, and artistic/civic/cultural displays or messages. Off-premises Signs and Outdoor Advertising Signage shall not be permitted.
- (b) Deviations from the signage standards established under Section 9.906(e) of the Ordinance to allow up to 3,000 square feet of wall signage per street frontage (in addition to any approved electronic signs (video or LED)). Signage shall be located with the sign zones shown on RZ-06 and RZ-07. Design and location of a master sign plan shall be reviewed and approved by the Planning Department prior to application for sign permits. This signage shall be limited to building identification, tenant identification, and artistic/civic/cultural displays or messages. Off-premises Signs and Outdoor Advertising Signage shall not be permitted.
- (c) Deviations from the street right-of-way and streetscape requirements established under 9.906(i2)(f) of the Ordinance in order to accommodate temporary retail vendor zones, within the right-of-way or setback, subject to the approval of any necessary Encroachment Agreements. The temporary retail vendor zones shall be allowed only in the location specified on the Technical Data Sheet. Any vendors within the retail vendor zone must comply with any applicable street vendor ordinances or policies.
- (e) Deviations from the street right-of-way and streetscape requirements established under Section 9.906(i2)(f) of the Ordinance to remove the requirement to provide furniture or benches within the right-of-way along the Site's Tryon Street frontage.
- Deviations from setback requirements established under Section 9.905(2) of the Ordinance, and any applicable streetscape plans in order to allow a reduced setback of fourteen (14) feet measured from the back of curb along Stonewall Street. Portions of the Site's frontages on S. College Street, E. Hill Street and S. Tryon Street must comply with standard Ordinance provisions. Structures within the reduced setback area shall be limited to retaining walls and other features necessary to accommodate the publicly accessible plaza on-grade with Tryon Street, no buildings shall be permitted in the reduced setback area. Walls within the reduced setback area shall incorporate plantings, integrated seating, or other features to stimulate pedestrian interest; all as generally depicted on RZ-03, RZ-04, RZ-05 and RZ-09. Additionally, such walls shall be made of decorative architectural precast or stone or other natural materials, or a combination
- (g) Deviations from the urban open space seating and tree requirements established under Sections 9.906(4)(d) and (e) of the Ordinance to remove prescribed seating and tree requirements within any non-required, non-public open spaces areas. Standard seating and tree requirements shall be met within portions of the urban open space areas required to meet the minimum UMUD urban open space requirement. Areas not subject to seating and tree requirements are generally identified on RZ-02.
- (h) Deviations from the loading standards established under Section 9.907(2)(c) of the Ordinance to allow a 50% reduction in the number required of loading spaces.
- (i) To allow for a ten (10) foot overhead encroachment into the twenty-two (22) foot streetscape area along Stonewall Street, as recommended by the Center City Transportation Plan, in order to accommodate a cantilevered building design starting at a minimum of twenty-one (21) feet above the sidewalk. To be clear, this encroachment area shall not be permitted at the building's base level.



DEVELOPMENT DATA TABLE

3.5 acres +/-Site Area: Tax Parcels: Existing Zoning: Proposed Zoning:

Existing Uses:

Proposed Use:

Parking:

Maximum Building Height:

125-121-01, 125-121-02, 125-121-03, 125-121-05

UMUD and UMUD-O UMUD-O and UMUD-O (SPA)

Office, Vacant Buildings and Surface Parking Lots All Uses Permitted in UMUD District

Maximum Development: N/AMaximum Square Footage: N/A Maximum FAR: N/A

Must satisfy or exceed UMUD minimum requirements

This drawing and the design shown are the property eproduction, copying or other use of this drawing without their written consent is prohibited and any nfringement will be subject to legal action.

© Little 2014

315 Westpark Drive Charlotte, NC 28217 T: 704.525.6350 F: 704.561.8700

Rezoning Petition 2014-079

06/19/14 **↑** PER REVIEW 11.21.14 PER REVIEW AMENDMENT

EDDIE PORTIS, AIA, LEED® AP BD+0 FRANK DEBOLT, AIA, LEED® AP BD+

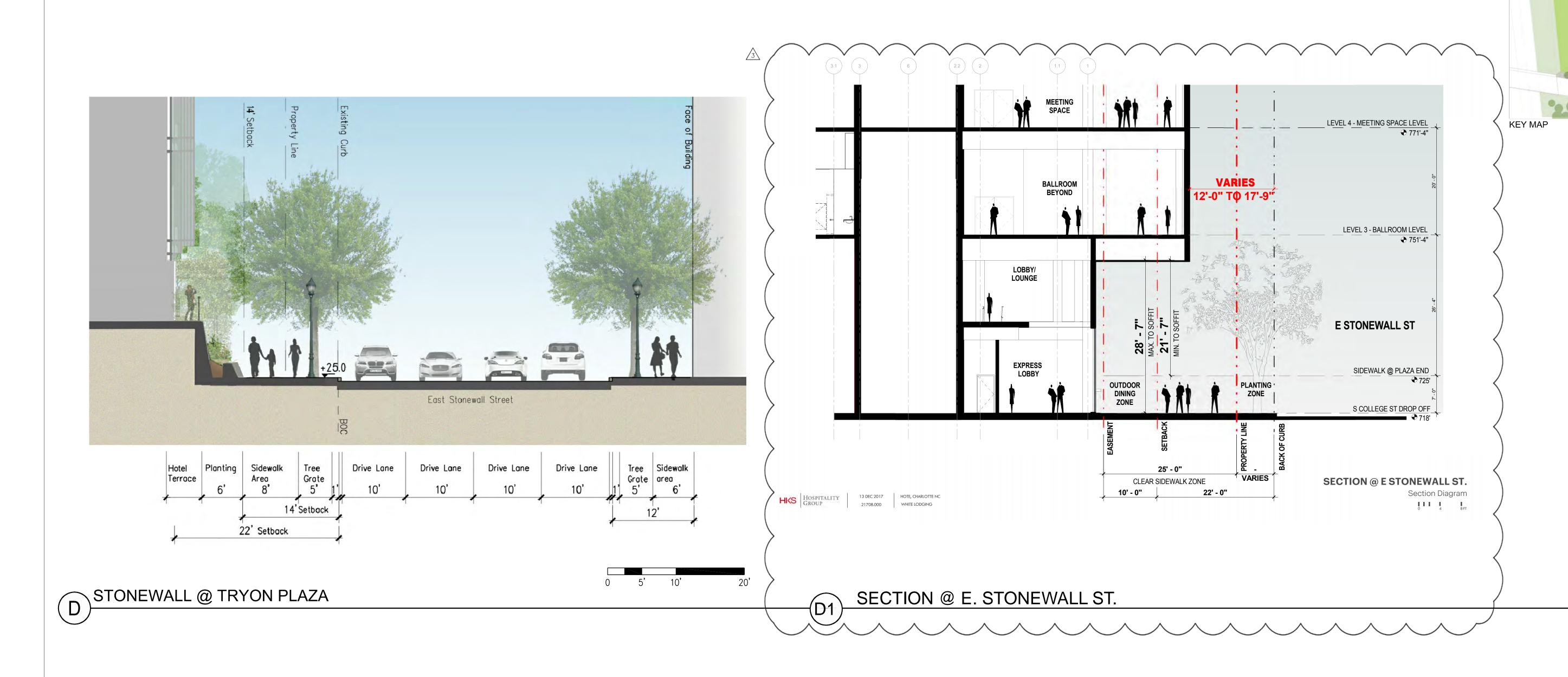
CHRISTOPHER HOYT, AIA **TRYON PLACE**

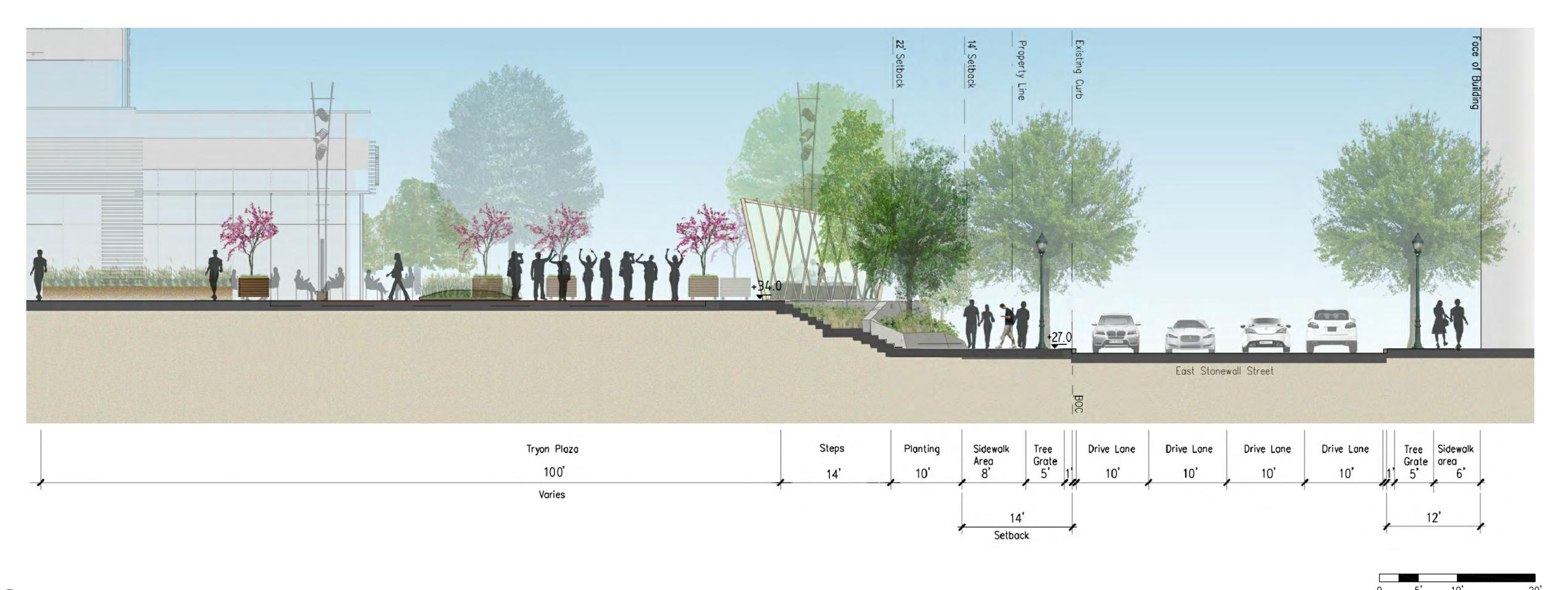
OFFICE **601 SOUTH TRYON** CHARLOTTE, NC

PROJECT NO. 132.9153.00

SHEET TITLE DEVELOPMENT STANDARDS REQUIRED UMUD **URBAN OPEN SPACE** CALCULATIONS

STREET CROSS SECTIONS







5815 Westpark Drive Charlotte, NC 28217 T: 704.525.6350 F: 704.561.8700

infringement will be subject to legal action.

strategy planning architecture landscape interiors

Rezoning Petition 2014-079

PRINCIPAL IN CHARGE
EDDIE PORTIS, AIA, LEED® AP BD+C

TRYON PLACE OFFICE

601 SOUTH TRYON CHARLOTTE, NC

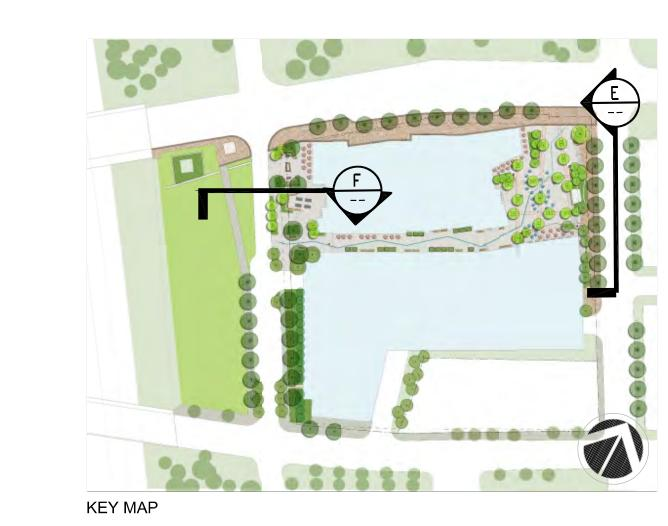
132.9153.00

STREET CROSS SECTION

RZ-04

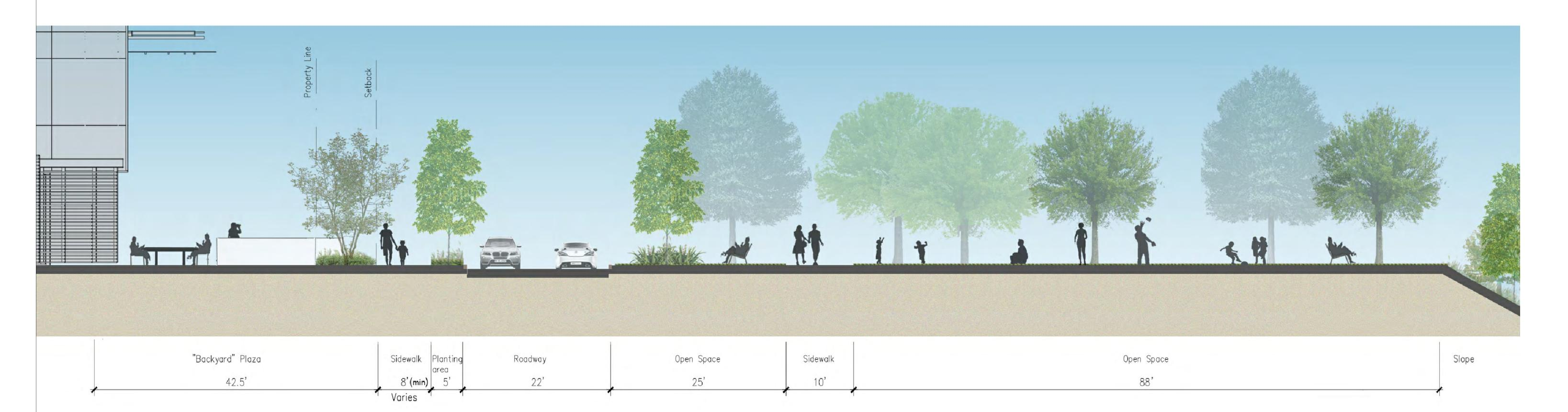
C STONEWALL @ TRYON PLAZA

STREET CROSS SECTIONS





EAST STONEWALL STREET



F)HILL STREET @ "BACKYARD" AND PUBLIC PARK

NO CHANGES TO THIS SHEET.



5815 Westpark Drive Charlotte, NC 28217 T: 704.525.6350 F: 704.561.8700

W W W . little on line.com

This drawing and the design shown are the property of Little Diversified Architectural Consulting. The reproduction, copying or other use of this drawing without their written consent is prohibited and any

infringement will be subject to legal action.

WATG

strategy planning architecture landscape interior

vine | 6A | 949 574 8500 wate.com

TRYON PLACE

Rezoning Petition 2014-079

ISSUE DATE

06/19/14

REVISIONS

NO. REASON DAT

PER REVIEW 10.17.1

COMMENTS

PER REVIEW 211.21.1

SITE PLAN 12.18.1

AMENDMENT

PROJECT TEAM

PRINCIPAL IN CHARGE

EDDIE PORTIS, AIA, LEED® AP BD+C

PROJECT MANAGER

FRANK DEBOLT, AIA, LEED® AP BD+C

PROJECT ARCHITECT

TRYON PLACE OFFICE

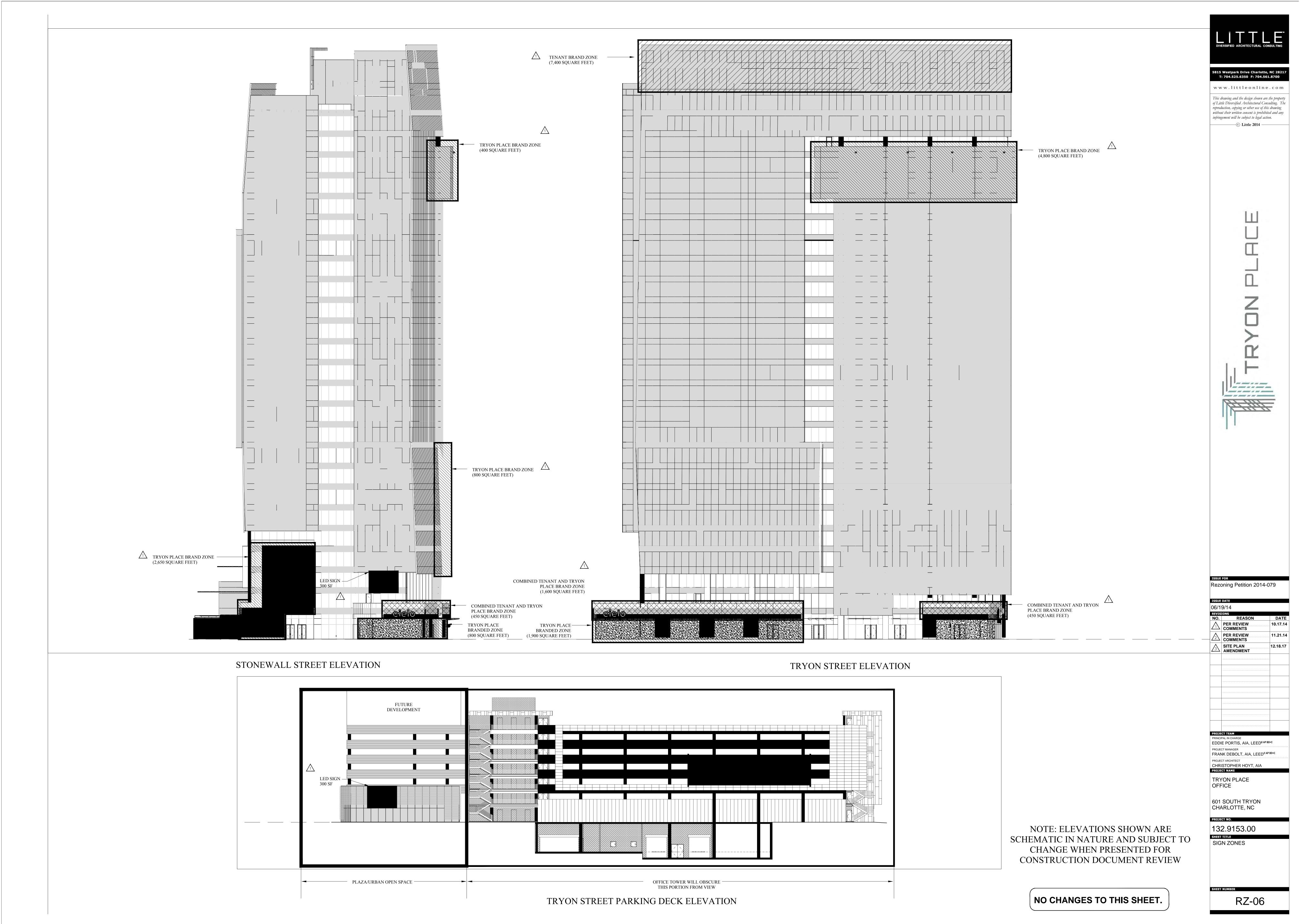
601 SOUTH TRYON CHARLOTTE, NC

132.9153.00

SHEET TITLE

STREET CROSS SECTION

0 5' 10' 20'





5815 Westpark Drive Charlotte, NC 28217 T: 704.525.6350 F: 704.561.8700

www.littleonline.com

This drawing and the design shown are the property of Little Diversified Architectural Consulting. The reproduction, copying or other use of this drawing without their written consent is prohibited and any infringement will be subject to legal action.

© Little 2014 —

TRYON PLACE

Rezoning Petition 2014-079

ISSUE DATE

06/19/14

REVISIONS

NO. REASON DATE

PER REVIEW 10.17.1

COMMENTS

PER REVIEW 11.21.1

COMMENTS

SITE PLAN 12.18.13

AMENDMENT

PROJECT TEAM

PRINCIPAL IN CHARGE

EDDIE PORTIS ALA LEED® AP BD+C

PROJECT MANAGER
FRANK DEBOLT, AIA, LEED® AP BD+C
PROJECT ARCHITECT
CHRISTOPHER HOYT, AIA
PROJECT NAME

TRYON PLACE OFFICE

601 SOUTH TRYON CHARLOTTE, NC

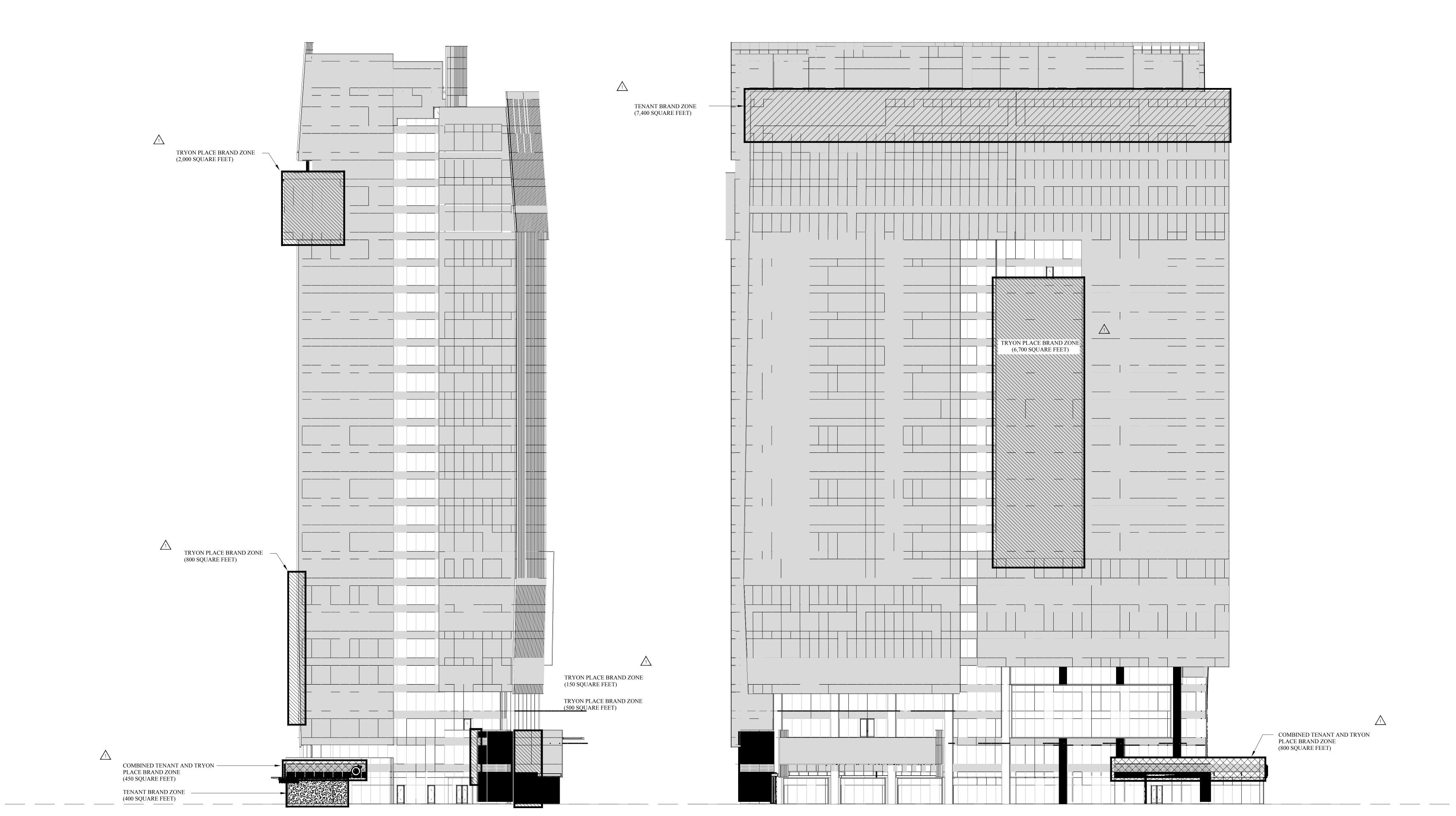
ROJECT NO.

132.9153.00
SHEET TITLE
SIGN ZONES

RZ-07

NO CHANGES TO THIS SHEET.

NOTE: ELEVATIONS SHOWN ARE SCHEMATIC IN NATURE AND SUBJECT TO CHANGE WHEN PRESENTED FOR CONSTRUCTION DOCUMENT REVIEW



HILL STREET ELEVATION

COLLEGE STREET ELEVATION





This drawing and the design shown are the property of Little Diversified Architectural Consulting. The reproduction, copying or other use of this drawing without their written consent is prohibited and any infringement will be subject to legal action.

WATG

strategy planning architecture landscape interiors

PROJECT TEAM

PRINCIPAL IN CHARGE

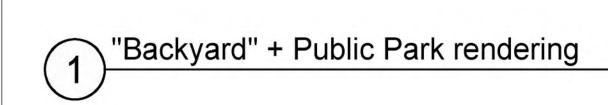
EDDIE PORTIS, AIA, LEED® AP BD+C

PROJECT MANAGER
FRANK DEBOLT, AIA, LEED® AP BD+C

CONCEPTUAL SITE PLAN

IMAGERY







South Tryon Street tree pit Match Tryon Mall standards



E Stonewall Street trees and materials Match Tryon Mall standards



South Tryon Street trees

- Quercus phellos Willow oak
- Match Tryon Mall standards



Back Porch Fireplace

- Metal finish
- Open on both sides





Promenade building entry pavers Match Tryon Mall standards



Urban Lounge Materials to be determined



"Movable" Trees

- 4' x 6' planter boxes
- Materials to be determined



Tryon Plaza pavers

Pattern and materials to be determined

Rezoning Petition 2014-079

5815 Westpark Drive Charlotte, NC 28217 T: 704.525.6350 F: 704.561.8700

www.littleonline.com

This drawing and the design shown are the property of Little Diversified Architectural Consulting. The reproduction, copying or other use of this drawing without their written consent is prohibited and any infringement will be subject to legal action.

WATG

ISSUE	DATE	
06/1	9/14	
REVIS		
NO.	REASON	DATE
\triangle	PER REVIEW COMMENTS	10.17.1
2	PER REVIEW COMMENTS	11.21.1
3	SITE PLAN AMENDMENT	12.18.1
	,,,,,,,,,,,,,,,,,,,,,,,,,,,,,,,,,,,,,,,	

ı	
	PROJECT TEAM
	PRINCIPAL IN CHARGE
	EDDIE PORTIS, AIA, LEED®APBD
	PROJECT MANAGER

FRANK DEBOLT, AIA, LEED SAP BD+C PROJECT ARCHITECT CHRISTOPHER HOYT, AIA

TRYON PLACE OFFICE

601 SOUTH TRYON CHARLOTTE, NC

PROJECT NO. 132.9153.00

Imagery

STONEWALL PLAN AND ELEVATION



5815 Westpark Drive Charlotte, NC 28217 T: 704.525.6350 F: 704.561.8700

This drawing and the design shown are the property of Little Diversified Architectural Consulting. The reproduction, copying or other use of this drawing without their written consent is prohibited and any

infringement will be subject to legal action.

WATG

strategy planning architecture landscape in

invine | CA | 949 574 8500 wat

TRYON PLACE

ISSUE FOR
Rezoning Petition 2014-079

PRINCIPAL IN CHARGE
EDDIE PORTIS, AIA, LEED®APBD+C
PROJECT MANAGER
FRANK DEBOLT, AIA, LEED®APBD+C

PROJECT ARCHITECT
CHRISTOPHER HOYT, AIA
PROJECT NAME

TRYON PLACE OFFICE

601 SOUTH TRYON CHARLOTTE, NC

PROJECT NO.

132.9153.00

SHEET TITLE

Stonewall Plan and Elevation

HEET NUMBER

