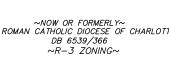


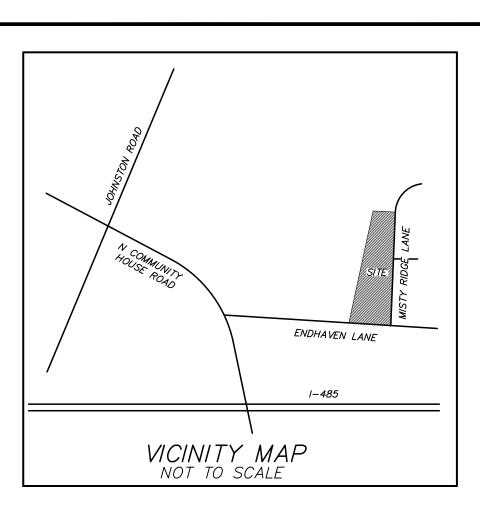
GREENWAY VILLAGE CHARLOTTE, NORTH CAROLINA

OWNER: NEW START III LLC. 6719-C Fairview Road Charlotte, NC 28210

PRELIMINARY PLANNED MULTI-FAMILY SUBDIVISION APPROVAL CHARLOTTE-MECKLENBURG PLANNING DEPARTMENT By Brent Wilkinson 1/13/2016







NOTE:

THE SITE PLAN SHOWN ON THE COVER IS FOR GENERAL REFERENCE. SEE SHEET L-101 FOR ADDITIONAL SITE DATA AND PLAN INFORMATION.

DRAWING INDEX

L-COV	COVER SHEET			
RZ-1	TECHNICAL DATA SHEET			
RZ-2	SCHEMATIC SITE PLAN			
RZ-3	BUILDING ELEVATIONS			
L-100	EXISTING CONDITIONS/ DEMOLITION PLAN			
L-101	SITE PLAN			
L-102	SITE PLAN (SOUTH)			
L-103	SITE PLAN (NORTH)			
L-104	LANDSCAPE PLAN			
L-200	OVERALL GRADING PLAN			
L-201	GRADING PLAN - SOUTH			
L-202	GRADING PLAN - NORTH			
L-203	WATER QUALITY MASTER PLAN			
L-204	WATER QUALITY DETAILS			
L-205	STORM DRAINAGE AREA MAP			
L-206	SAND FILTER DRAINAGE AREA MAP			
L-300	EROSION CONTROL PLAN - PHASE 1			
L-301	EROSION CONTROL PLAN - PHASE 2			
L-400	ROADWAY IMPROVEMENTS			
L-401	TRAFFIC CONTROL PLAN			
L-402	INTERSECTION SIGHT DISTANCE			
L-403	PRIVATE STREET PROFILE			
L-500	DETAILS			
L-501	DETAILS			
L-502	DETAILS			
L-600	SCHEMATIC UTILITY PLAN			






0'		60'	120'	240
			SCALE: 1"=60'	
	IONS:	_		
No.	Date	Ву	Description	
1	10/6/15	MEA	PER CITY REVIEW COMMENTS	
	1			



Ш О OUP 1 G Ž N N Ц NT П CHARLOTTE, PACE DEVELOPMEN^T CHARLOTTE, N ¥ ∕ **GREENW**





CORPORATE CERTIFICATIONS NC PE : C-2930 NC LA : C-253 SC ENG : NO. 3599 SC LA : NO. 211

Project Manager:	SSW
Drawn By:	MEA
Checked By:	MDL
Date:	7/10/15
Project Number:	15020

Sheet Number:



